14.67+/- ACRES OF LIGHT INDUSTRIAL LAND NEAR HIRAM

0 THOMPSON ROAD, HIRAM, GA 30141





THE MERIDIAN REAL ESTATE GROUP 234 Roswell St Ste 100

Marietta, GA 30064



PRESENTED BY:

TONY MORRIS C: (404) 218-8267 tony@themeridianway.com 327164, GA

JOHN ROSE 0:678-859-0533 john@themeridianway.com COLDWELL BANKER REALTY Broker 0:770-429-0600

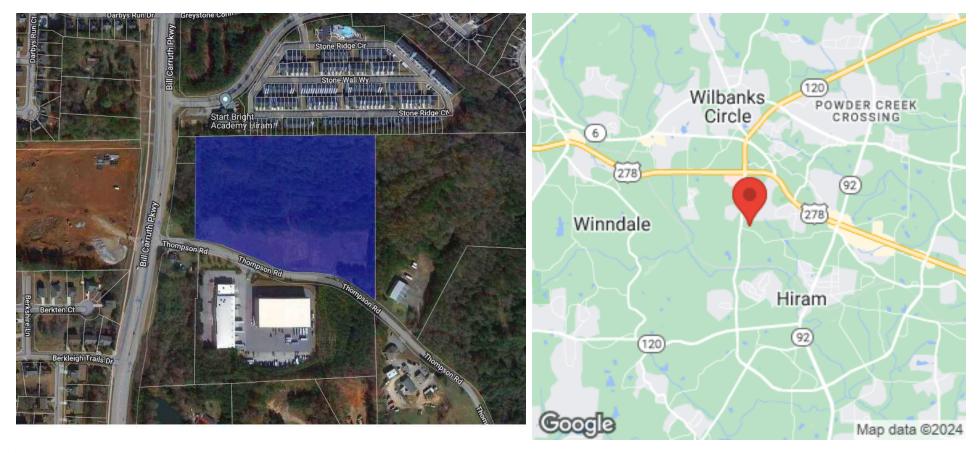
Each Office Independently Owned and Operated

The calculations and data presented are deemed to be accurate, but not guaranteed. They are intended for the purpose of illustrative projections and analysis. The information provided is not intended to replace or serve as substitute for any legal, accounting, investment, real estate, tax or other professional advice, consultation or service. The user of this software should consult with a professional in the respective legal, accounting, tax or other professional area before making any decisions.

EXECUTIVE SUMMARY

0 THOMPSON ROAD





OFFERING SUMMARY

PRICE:	\$2,700,000
LOT SIZE:	14.67+/- Acres
PRICE / ACRE:	\$184k
ZONING:	I-1
PARCEL:	013165

PROPERTY OVERVIEW

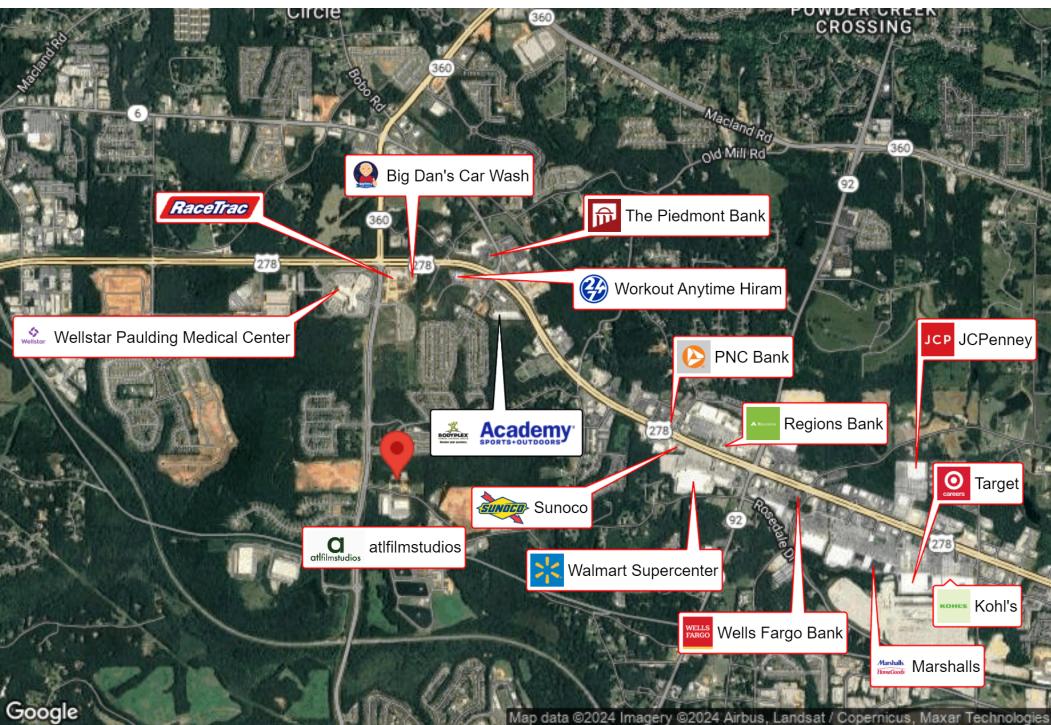
14.67+/- acres of Light Industrial land in East Paulding County with 1,000'+/- of road frontage along Thompson Road at Bill Carruth Parkway. Convenient to Downtown Hiram & Dallas. Directly across the street from Atlanta Film Studios. Near the Wellstar Paulding Medical Center. Sewer and water connections available.

PROPERTY HIGHLIGHTS

- Light Industrial Zoning
- Sewer and Water are available on property
- Close to the Wellstar Paulding Medical Center and Atlanta Film Studios
- Excellent site for a wide range of Commercial and Light Industrial uses

BUSINESS MAP

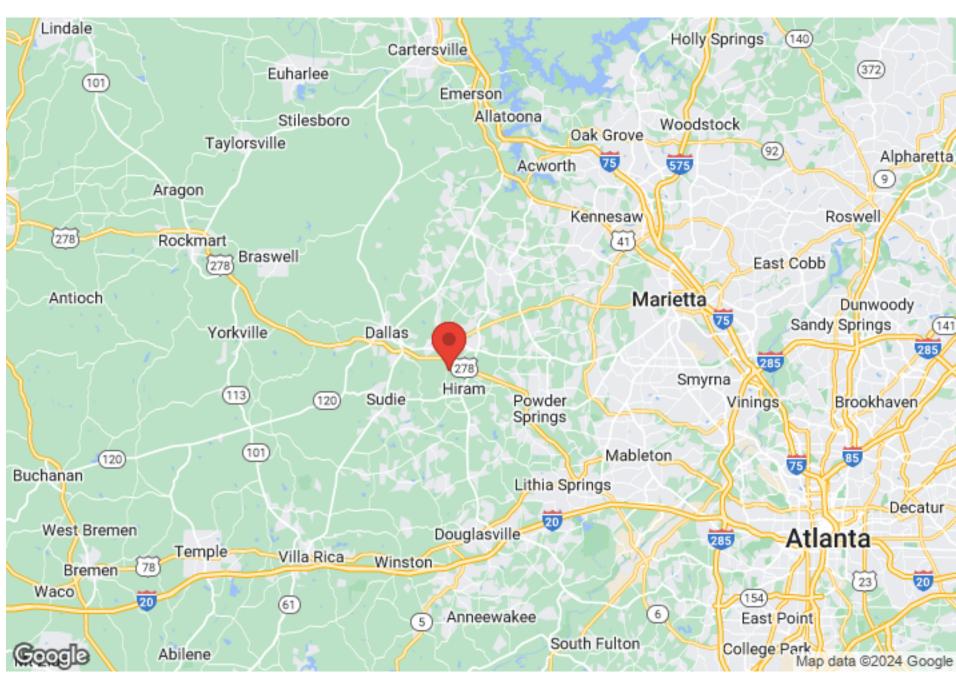




REGIONAL MAP 0 THOMPSON ROAD



141

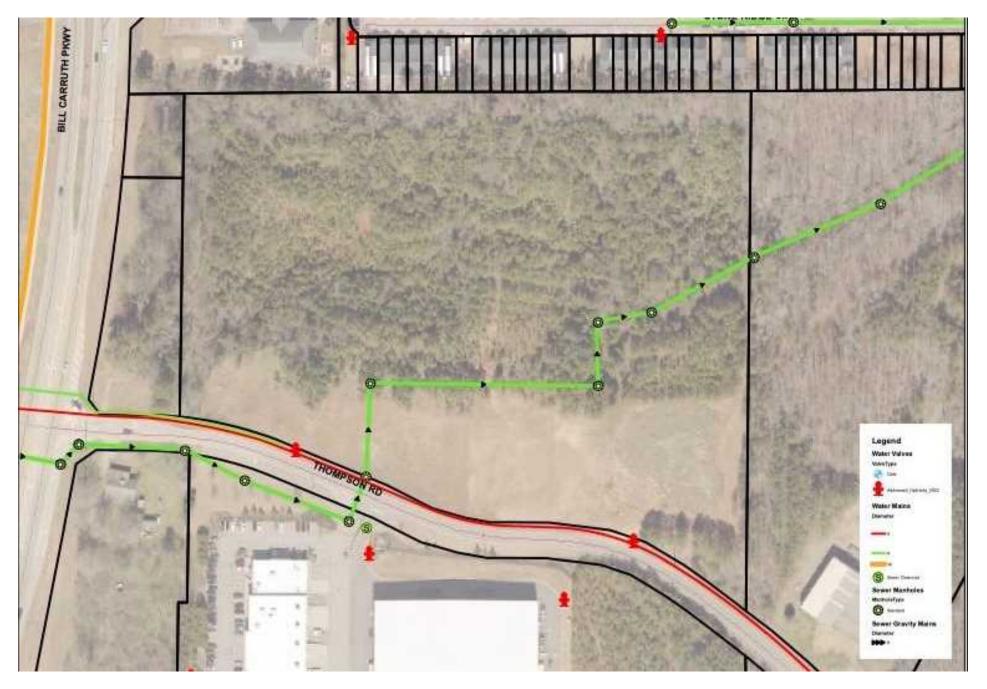












DEMOGRAPHICS

0 THOMPSON ROAD



	92 Shiloh West	Population	1 Mile	3 Miles	5 Miles
	Silion west	Male	N/A	12,315	41,923
61 months	THE HUNT CLUB	Female	N/A	12,842	42,324
Westfork		Total Population	N/A	25,157	84,247
Roxana					
Windmill		Age	1 Mile	3 Miles	5 Miles
Creek		Ages 0-14	N/A	6,044	19,621
Oreck		Ages 15-24	N/A	3,728	12,867
		Ages 25-54	N/A	9,923	33,049
Westweet	West Hampton	Ages 55-64	N/A	2,732	9,302
Westward Ho Wildwo	od	Ages 65+	N/A	2,730	9,408
White Forest	120	Income	1 Mile	3 Miles	5 Miles
White Forest	92	Median	N/A	\$50,565	\$67,812
		< \$15,000	N/A	754	2,268
Pumpkin Dellas		\$15,000-\$24,999	N/A	925	2,746
Lianas -	Wynford	\$25,000-\$34,999	N/A	950	2,832
Wilbanks	Chase	\$35,000-\$49,999	N/A	1,499	4,107
278 Circle 36		\$50,000-\$74,999	N/A	2,163	7,229
		\$75,000-\$99,999	N/A	1,621	4,832
		\$100,000-\$149,999	N/A	806	3,832
Winndale	Country Lake	\$150,000-\$199,999	N/A	187	962
61		> \$200,000	N/A	61	426
	(278)				
Hiram	2/8	Housing	1 Mile	3 Miles	5 Miles
(120 Sudie (120 92	Powder	Total Units	N/A	9,690	30,983
		Occupied	N/A	8,883	28,380
	Springs	Owner Occupied	N/A	6,671	22,071
	Wesley Station	Renter Occupied	N/A	2,212	6,309
	Wesley Station	Vacant	N/A	807	2,603
	Clarkdale				
	Clarkuale				
Willow Creek ASBURY WOODS					
Willow Creek Asborr woods	Austell				
	Address				
Ash					
	Lithia Springs				
	T78				
6	78				
Goodh	d Kellogg				
Coogle Westwoo	Map data ©2024				
Heights	They will SEVET				