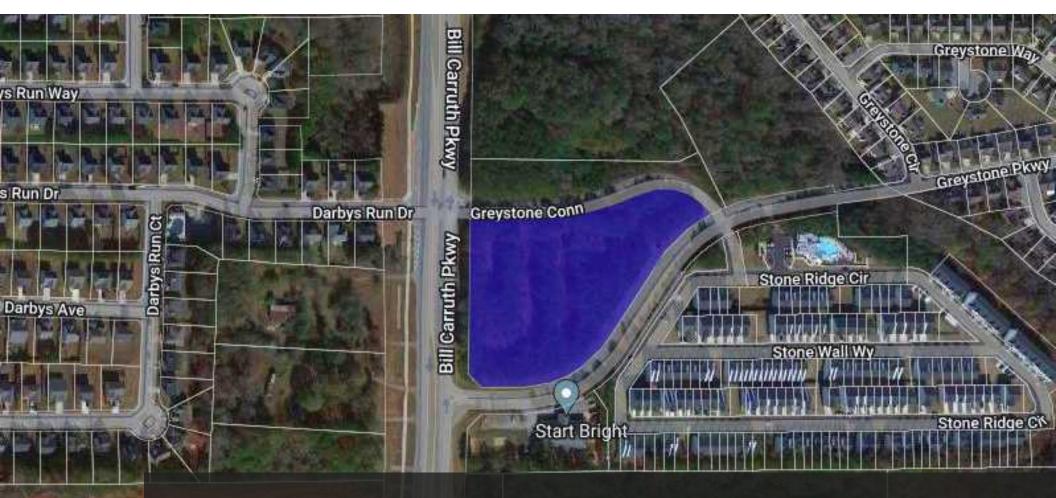
LAND FOR SALE

3.97+/- ACRES ON BILL CARRUTH PKWY







COMMERCIAL LAND DEVELOPMENT OPPORTUNITY

THE MERIDIAN REAL ESTATE GROUP 234 Roswell St Ste 100 Marietta, GA 30064



PRESENTED BY:

TONY MORRIS C: (404) 218-8267 tony@themeridianway.com 327164, GA JOHN ROSE 0: 678-859-0533 john@themeridianway.com COLDWELL BANKER REALTY Broker 0: 770-429-0600

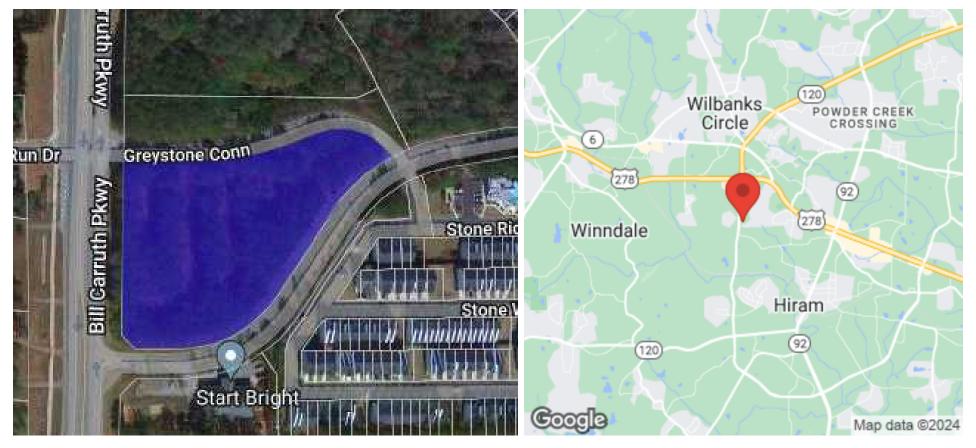
Each Office Independently Owned and Operated

The calculations and data presented are deemed to be accurate, but not guaranteed. They are intended for the purpose of illustrative projections and analysis. The information provided is not intended to replace or serve as substitute for any legal, accounting, investment, real estate, tax or other professional advice, consultation or service. The user of this software should consult with a professional in the respective legal, accounting, tax or other professional area before making any decisions.

EXECUTIVE SUMMARY

01 BILL CARRUTH PKWY





OFFERING SUMMARY

PRICE:	\$1,300,000
LOT SIZE:	3.97+/- Acres
PRICE / ACRE:	\$327,456
ZONING:	B-2
APN:	080660

PROPERTY OVERVIEW

3.97+/- acres of commercial land on Bill • Carruth Parkway and Greystone Parkway in Hiram, GA near the Wellstar Paulding Medical Center. Parcel can be sold • individually or combined with the adjoining parcel for a combined 12.37+/- acres to the north. Excellent location for Medical Office. Currently zoned B-2 for general commercial uses. Sewer is available.

PROPERTY HIGHLIGHTS

- Part of Paulding County's Wellness Corridor near the Wellstar Paulding Medical Center
- Sewer Connection Available
- 18.1k traffic count
- Potential site for a wide range of commercial and medical office uses

FULL ASSEMBLAGE MAP





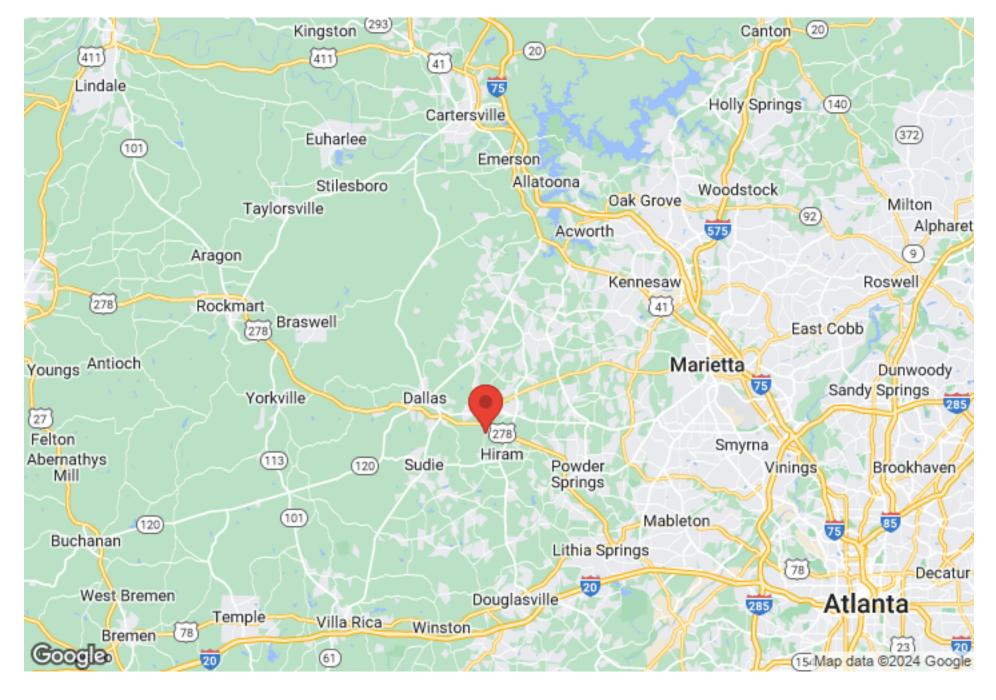
BUSINESS MAP 01 BILL CARRUTH PKWY





REGIONAL MAP





TOPOGRAPHY MAP





DEMOGRAPHICS



(92)		Population	1 Mile	3 Miles	5 Miles
	Shiloh West	Male	N/A	14,258	40,667
61	THE HUNT CLUB	Female	N/A	14,853	41,128
Westfork	THEHONT CLOB	Total Population	N/A	29,111	81,795
Roxana					
		Age	1 Mile	3 Miles	5 Miles
Windmill		Ages 0-14	N/A	6,901	19,088
Creek		Ages 15-24	N/A	4,291	12,472
		Ages 25-54	N/A	11,373	32,029
		Ages 55-64	N/A	3,186	9,025
Westward Ho Wildwood	West Hampton	Ages 65+	N/A	3,360	9,181
Wildwood					
White Forest	120	Income	1 Mile	3 Miles	5 Miles
White Forest 92		Median	N/A	\$49,082	\$67,533
		< \$15,000	N/A	1,014	2,268
Pumpkin Dallas	Allow Find	\$15,000-\$24,999	N/A	1,075	2,715
Dallas Wilbanks	Wynford	\$25,000-\$34,999	N/A	1,164	2,773
	Chase	\$35,000-\$49,999	N/A	1,864	4,027
278 Cir (360)		\$50,000-\$74,999	N/A	2,347	7,004
		\$75,000-\$99,999	N/A	1,951	4,663
		\$100,000-\$149,999	N/A	863	3,672
Winndale	Country Lake	\$150,000-\$199,999	N/A	194	869
		> \$200,000	N/A	61	426
61					
	278	Housing	1 Mile	3 Miles	5 Miles
Hiram	278	Housing Total Units	1 Mile N/A	3 Miles	5 Miles 30,158
		Total Units		11,384	30,158
Hiram	Powder	Total Units Occupied	N/A	11,384 10,405	30,158 27,596
Hiram		Total Units	N/A N/A	11,384	30,158
Hiram	Powder Springs	Total Units Occupied Owner Occupied	N/A N/A N/A	11,384 10,405 7,558	30,158 27,596 21,370
Hiram	Powder	Total Units Occupied Owner Occupied Renter Occupied	N/A N/A N/A N/A	11,384 10,405 7,558 2,847	30,158 27,596 21,370 6,226
Hiram	Powder Springs Wesley Station	Total Units Occupied Owner Occupied Renter Occupied	N/A N/A N/A N/A	11,384 10,405 7,558 2,847	30,158 27,596 21,370 6,226
120 Sudie 120 92	Powder Springs	Total Units Occupied Owner Occupied Renter Occupied	N/A N/A N/A N/A	11,384 10,405 7,558 2,847	30,158 27,596 21,370 6,226
Hiram	Powder Springs Wesley Station Clarkdale	Total Units Occupied Owner Occupied Renter Occupied	N/A N/A N/A N/A	11,384 10,405 7,558 2,847	30,158 27,596 21,370 6,226
120 Sudie 120 92	Powder Springs Wesley Station	Total Units Occupied Owner Occupied Renter Occupied	N/A N/A N/A N/A	11,384 10,405 7,558 2,847	30,158 27,596 21,370 6,226
120 Sudie 120 92 Willow Creek ASBURY WOODS	Powder Springs Wesley Station Clarkdale	Total Units Occupied Owner Occupied Renter Occupied	N/A N/A N/A N/A	11,384 10,405 7,558 2,847	30,158 27,596 21,370 6,226
120 Sudie 120 92	Powder Springs Wesley Station Clarkdale Austell	Total Units Occupied Owner Occupied Renter Occupied	N/A N/A N/A N/A	11,384 10,405 7,558 2,847	30,158 27,596 21,370 6,226
120 Sudie 120 92 Willow Creek ASBURY WOODS	Powder Springs Wesley Station Clarkdale Austell Lithia Springs	Total Units Occupied Owner Occupied Renter Occupied	N/A N/A N/A N/A	11,384 10,405 7,558 2,847	30,158 27,596 21,370 6,226
120 Sudie 120 92 Willow Creek ASBURY WOODS	Powder Springs Wesley Station Clarkdale Austell Lithia Springs	Total Units Occupied Owner Occupied Renter Occupied	N/A N/A N/A N/A	11,384 10,405 7,558 2,847	30,158 27,596 21,370 6,226
120 Sudie 120 (92) Willow Creek ASBURY WOODS Ash	Powder Springs Wesley Station Clarkdale Austell	Total Units Occupied Owner Occupied Renter Occupied	N/A N/A N/A N/A	11,384 10,405 7,558 2,847	30,158 27,596 21,370 6,226
120 Sudie 120 92 Willow Creek ASBURY WOODS	Powder Springs Wesley Station Clarkdale Austell Lithia Springs	Total Units Occupied Owner Occupied Renter Occupied	N/A N/A N/A N/A	11,384 10,405 7,558 2,847	30,158 27,596 21,370 6,226
120 Sudie 120 (92) Willow Creek ASBURY WOODS Ash	Powder Springs Wesley Station Clarkdale Austell Lithia Springs	Total Units Occupied Owner Occupied Renter Occupied	N/A N/A N/A N/A	11,384 10,405 7,558 2,847	30,158 27,596 21,370 6,226
120 Sudie 120 (92) Willow Creek ASBURY WOODS Ash	Powder Springs Wesley Station Clarkdale Austell Lithia Springs	Total Units Occupied Owner Occupied Renter Occupied	N/A N/A N/A N/A	11,384 10,405 7,558 2,847	30,158 27,596 21,370 6,226